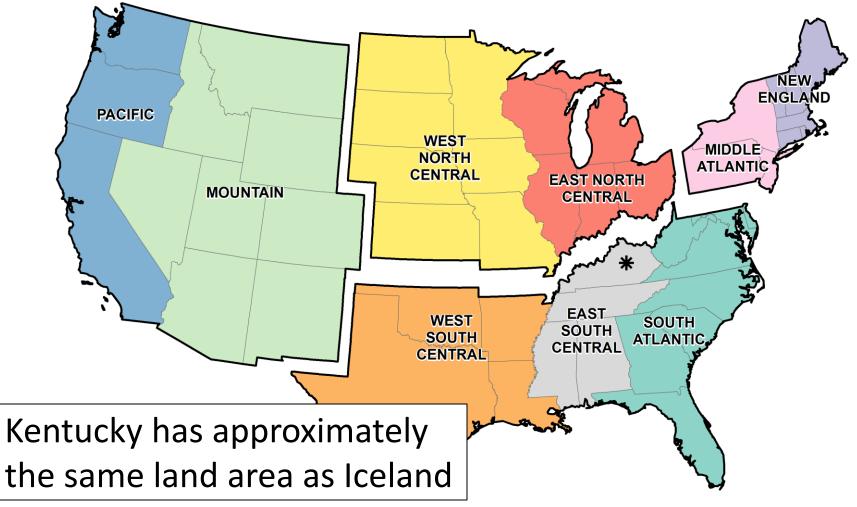
Kentucky: Demographics, Economics, and Politics

Matt Ruther Kentucky State Data Center University of Louisville





Kentucky within the U.S.



Source: U.S. Census Bureau





Population

- Total population (2013): 4,395,295
- Similar in population to New Zealand, Liberia, Ireland
- Ranks 26th in the United States
- Approximately 1-2% of the population is institutionalized
- Median age of the population is 39.3



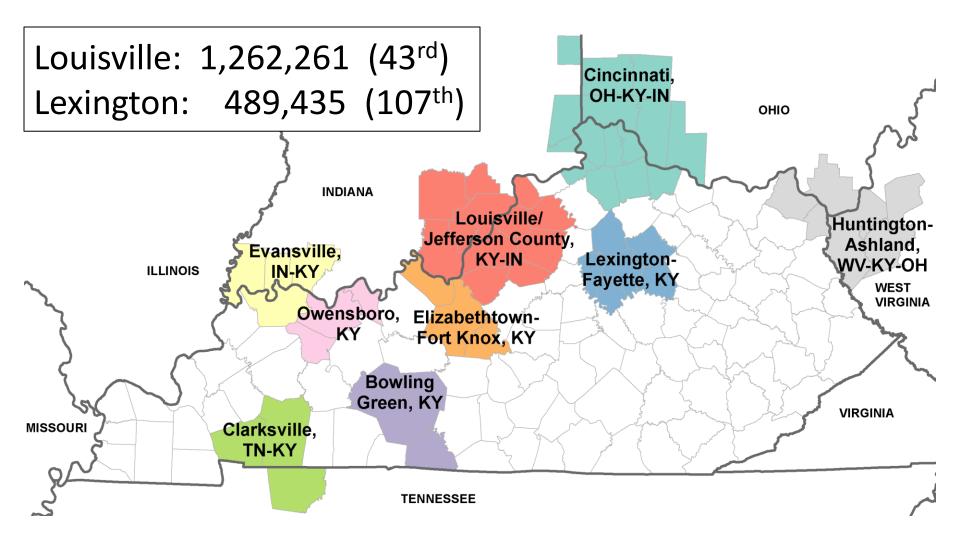


Cities

- Largest city is Louisville/Jefferson County with a population of 741,096* (17th in U.S.)
- Second largest city is Lexington-Fayette with a population of 295,803 (64th in U.S.)
- No other city with a population greater than 100,000
- Frankfort, the state capital, has a population of only 25,527



Metropolitan Areas



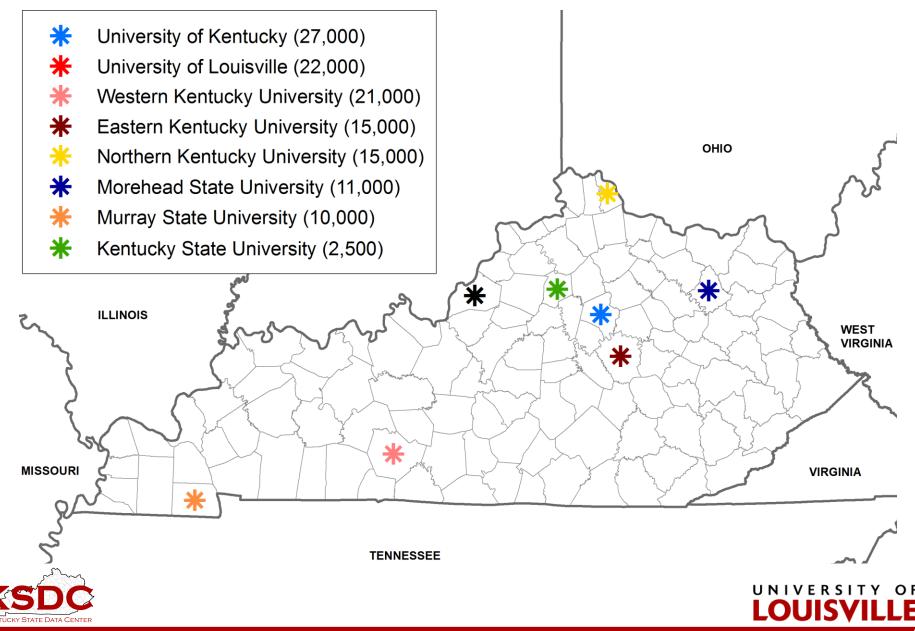
Source: U.S. Census Bureau, TIGER

KSDC KENTUCKY STATE DATA CENTER

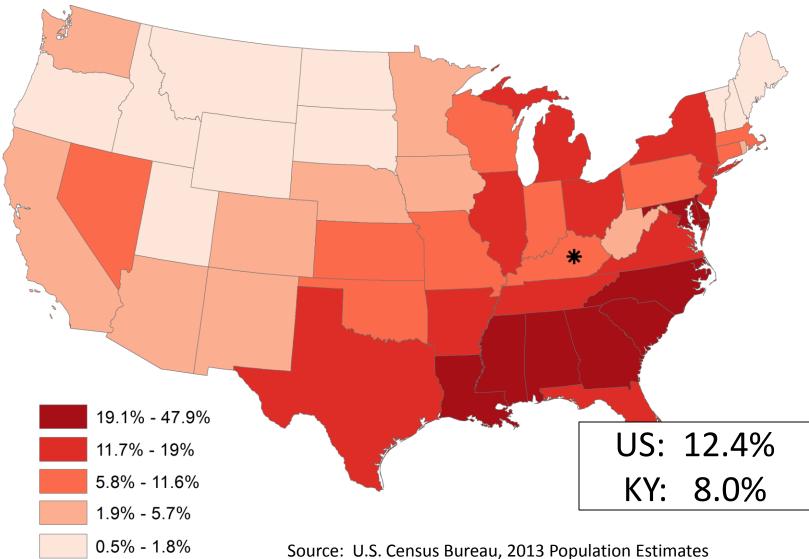




State Universities



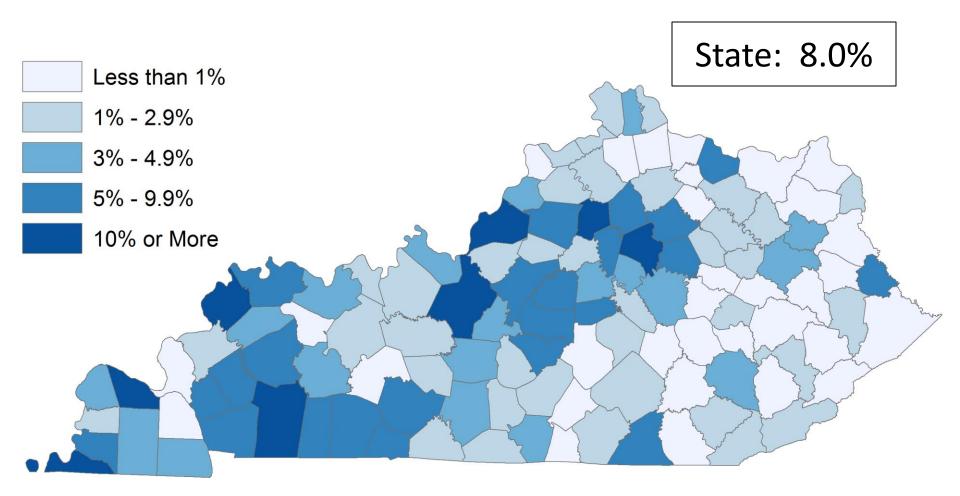
Black Population







Black Population

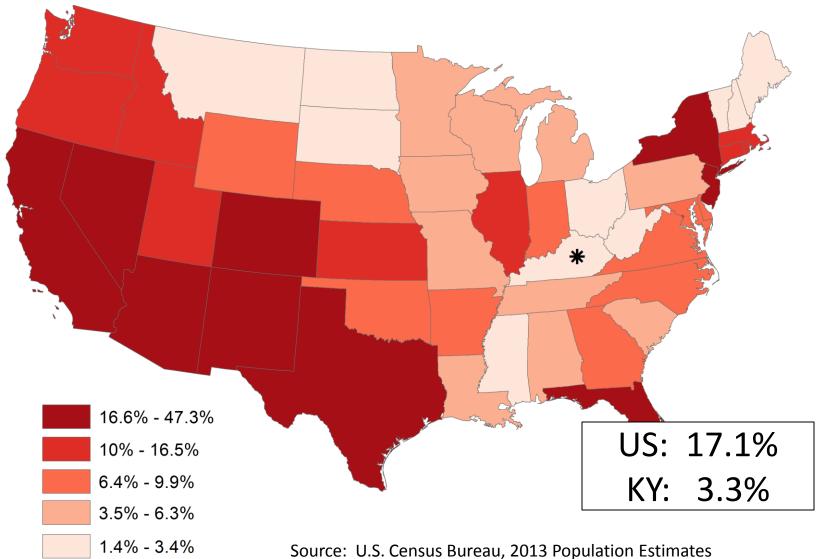


Source: U.S. Census Bureau, 2013 Population Estimates



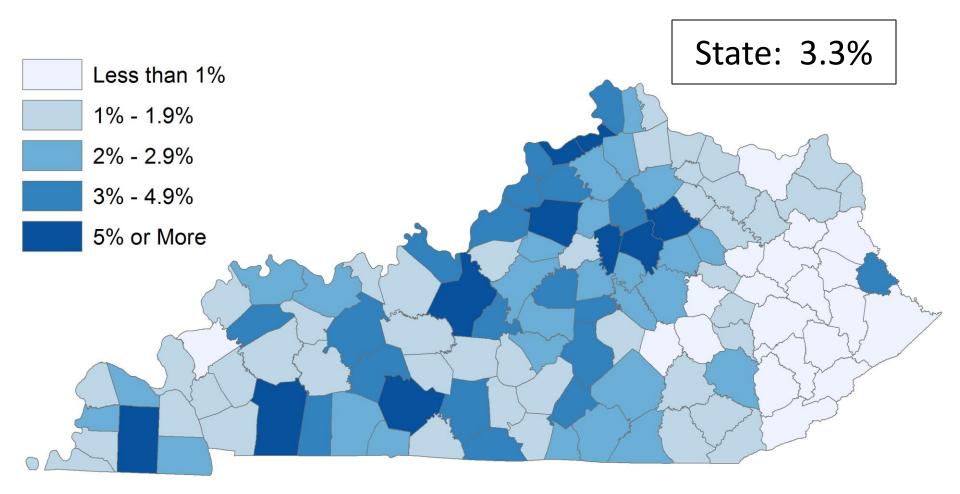


Hispanic Population





Hispanic Population

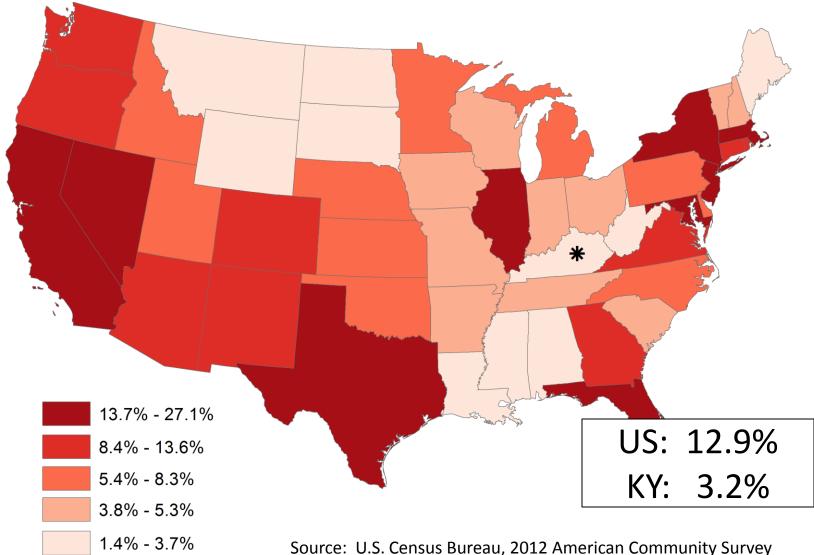


Source: U.S. Census Bureau, 2013 Population Estimates; Hispanic Leadership Network



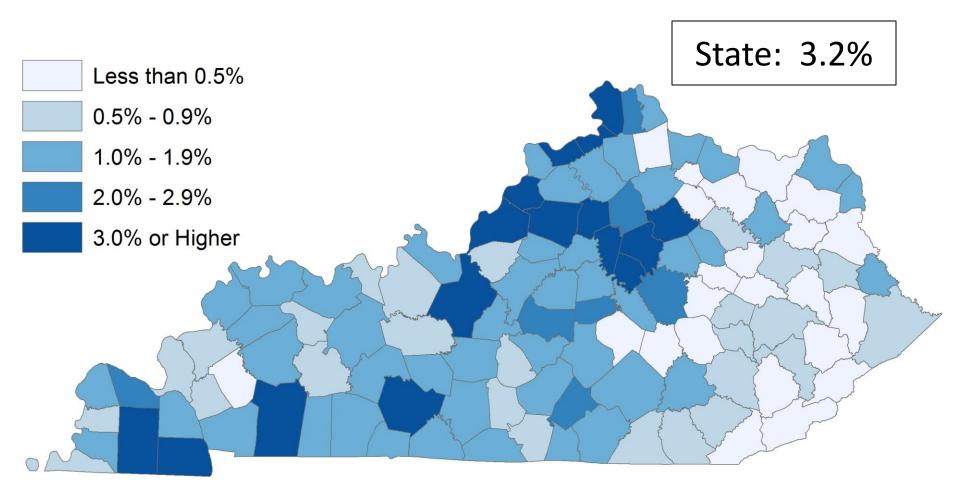


Foreign Born Population





Foreign Born Population

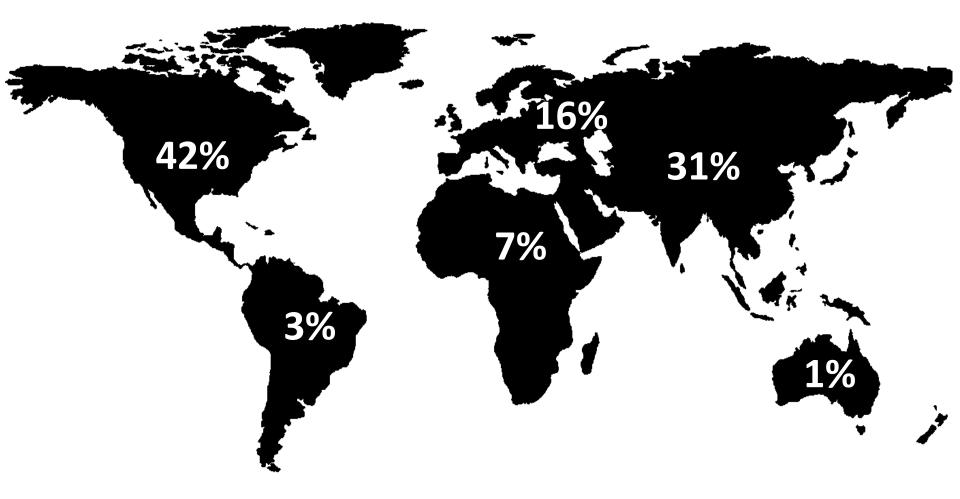


Source: U.S. Census Bureau, 2012 American Community Survey





Foreign Born Origin

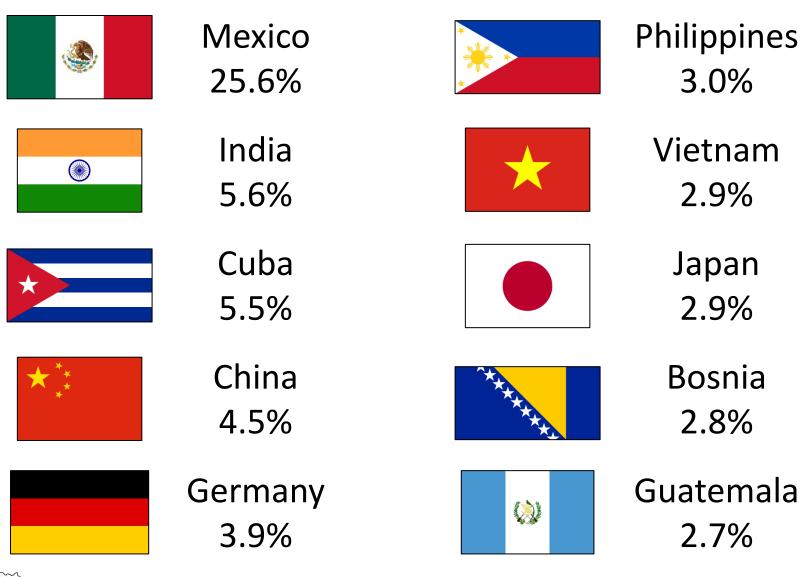


Source: U.S. Census Bureau, 2012 American Community Survey; NASA





Foreign Born Origin





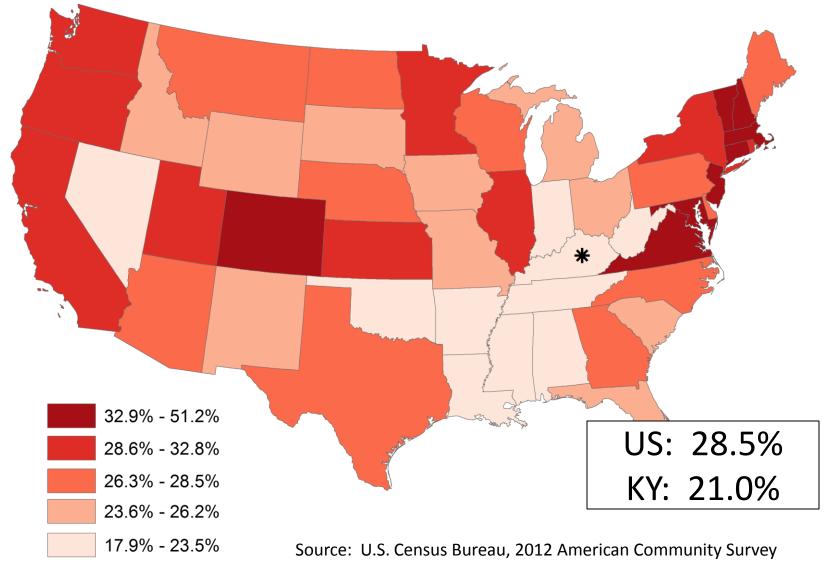
Source: U.S. Census Bureau, 2012 American Community Survey

15

UNIVERSITY

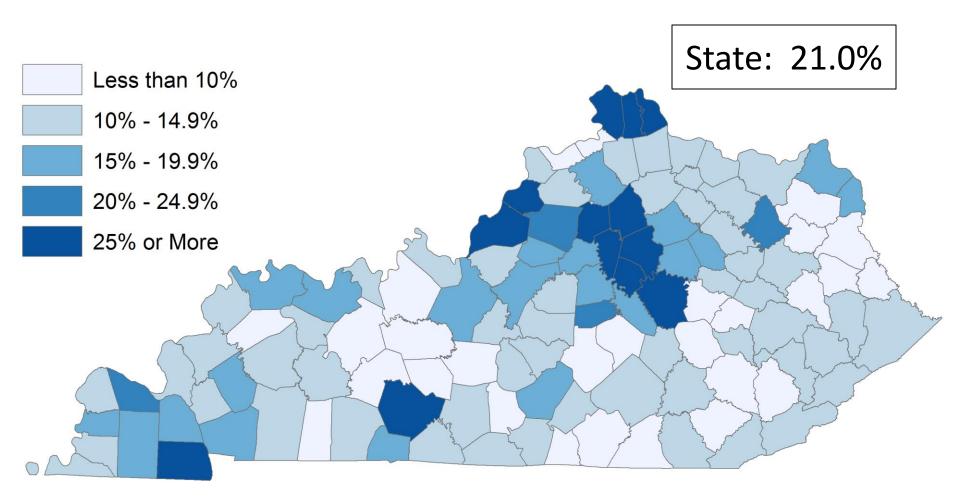
LOUISV

College Graduates





College Graduates



Source: U.S. Census Bureau, 2012 American Community Survey





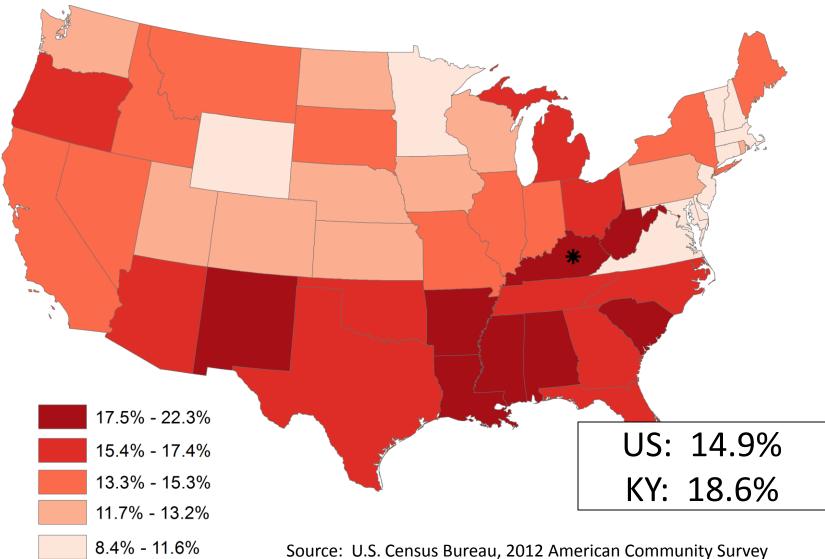
Brain Drain

- These maps show only the existing population with a college degree – they do not account for the number of degrees granted within the state
- There is some evidence of "brain drain" graduates leaving the state once they have completed the degree





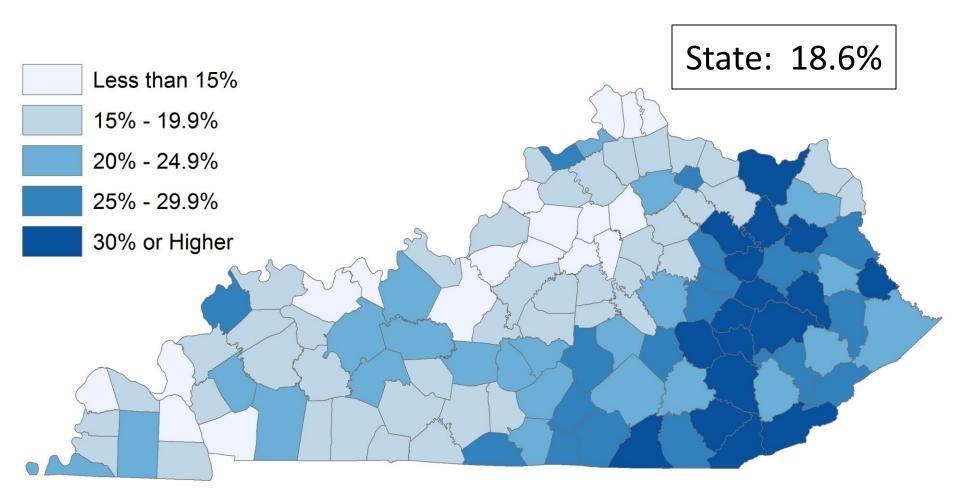
Poverty Rate







Poverty Rate

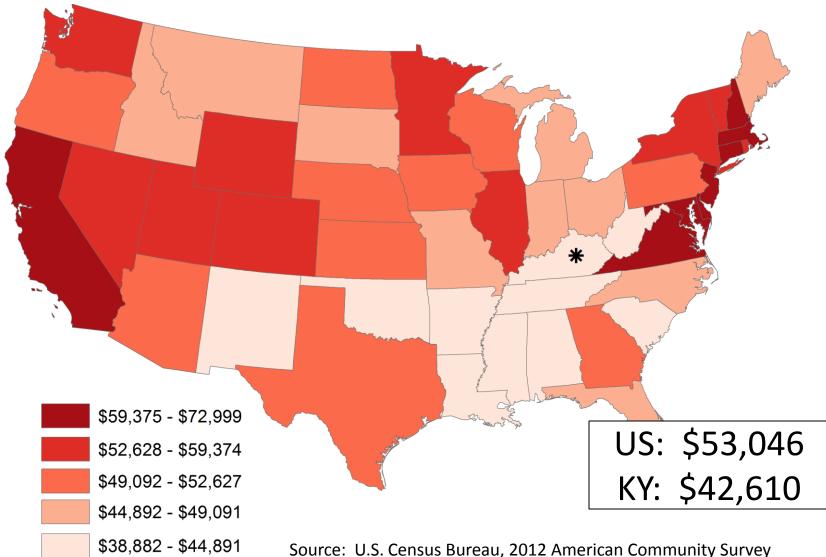


Source: U.S. Census Bureau, 2012 American Community Survey





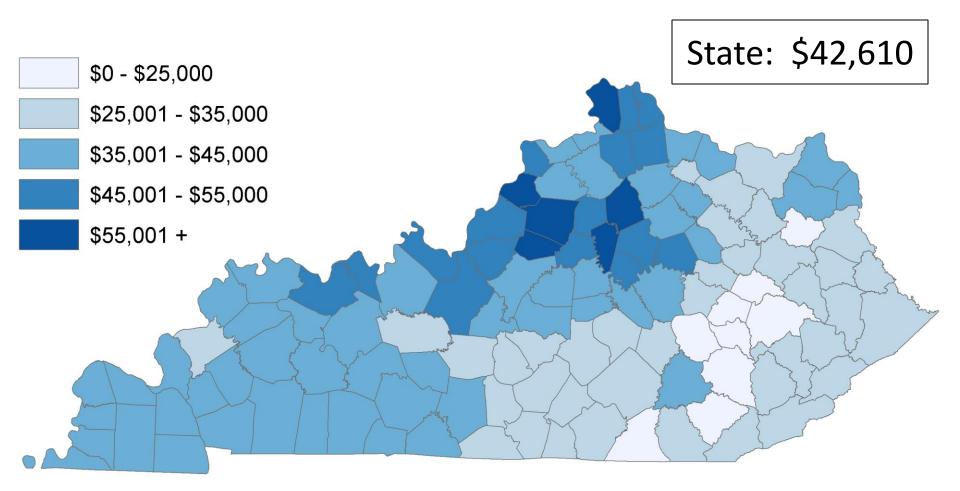
Median Household Income





21

Median Household Income

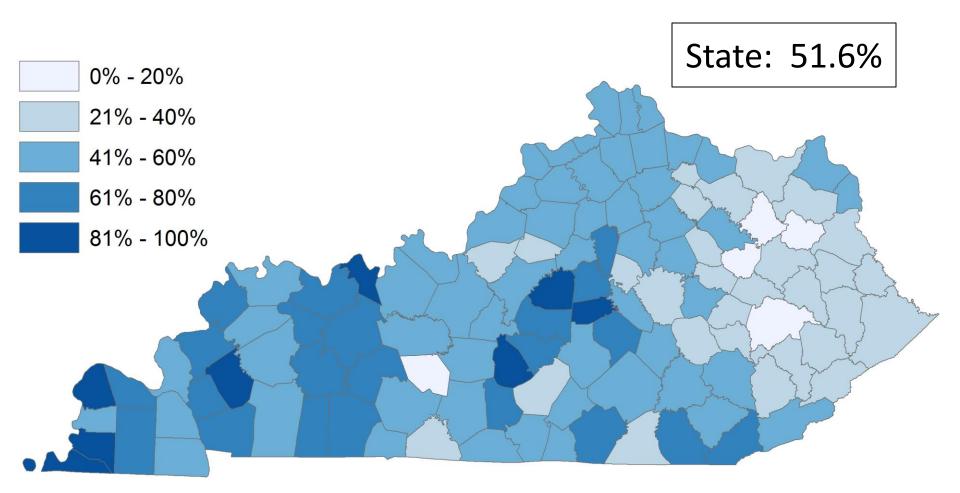


Source: U.S. Census Bureau, 2012 American Community Survey





Religion – Total Adherents

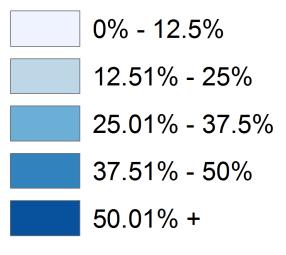


Source: Association of Religion Data Archives, Religious Congregations and Membership Study





Largest Religious Memberships



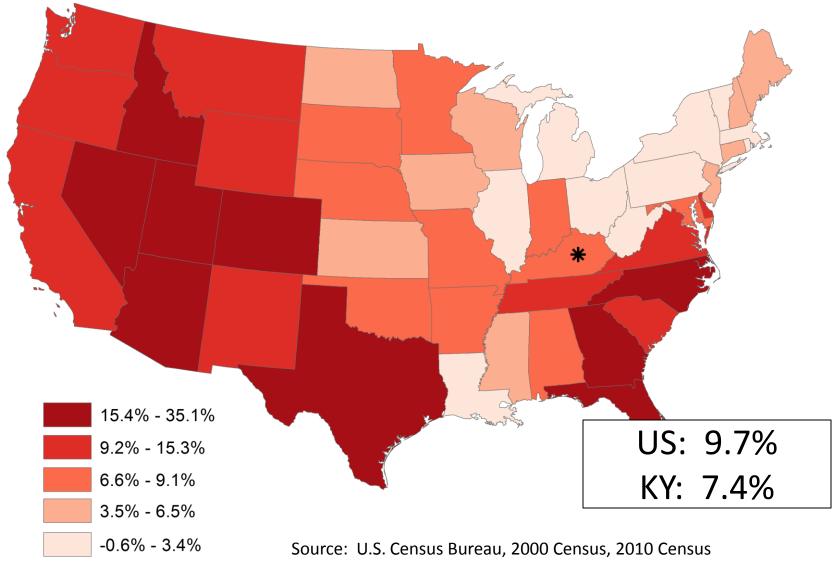
Evangelical Protestant

Catholic





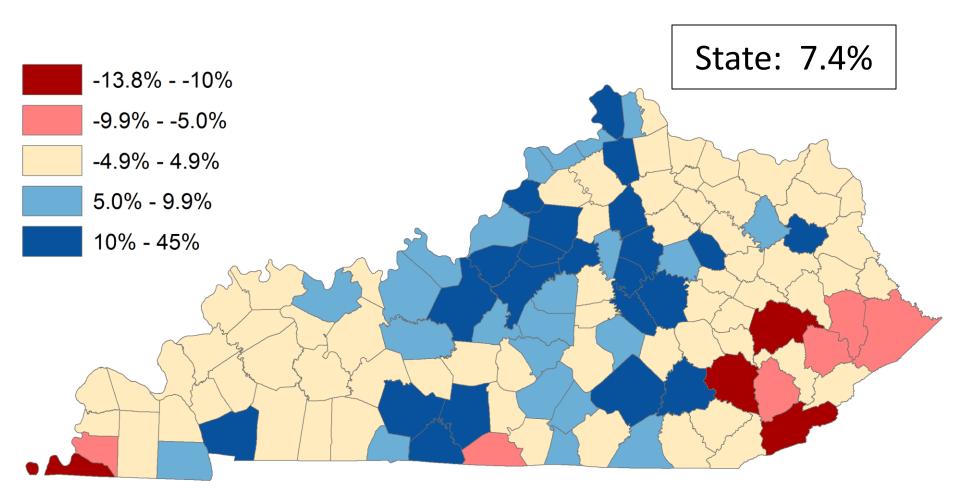
Population Change 2000-2010





UNIVERSITY

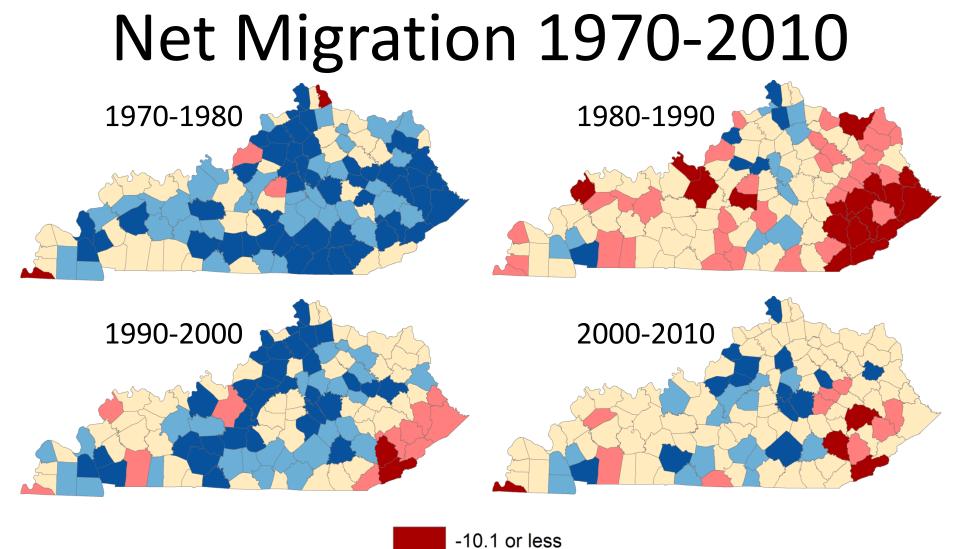
Population Change 2000-2010




Source: U.S. Census Bureau, 2000 Census, 2010 Census











LOUISVILLE

27

Urban, Suburban, and Rural

- In the last few decades, interstate migration in Kentucky has followed the national trend (suburbanization)
- Although Kentucky has a more rural population (24%) than the U.S. as a whole (6.3%), this population is declining
- The majority of population growth in the state is occurring in the metro areas



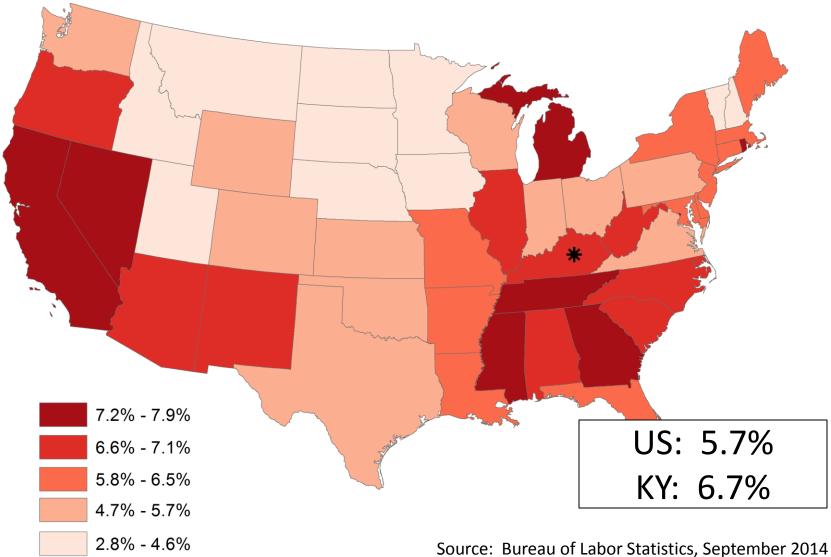
Economics





29

Current Unemployment

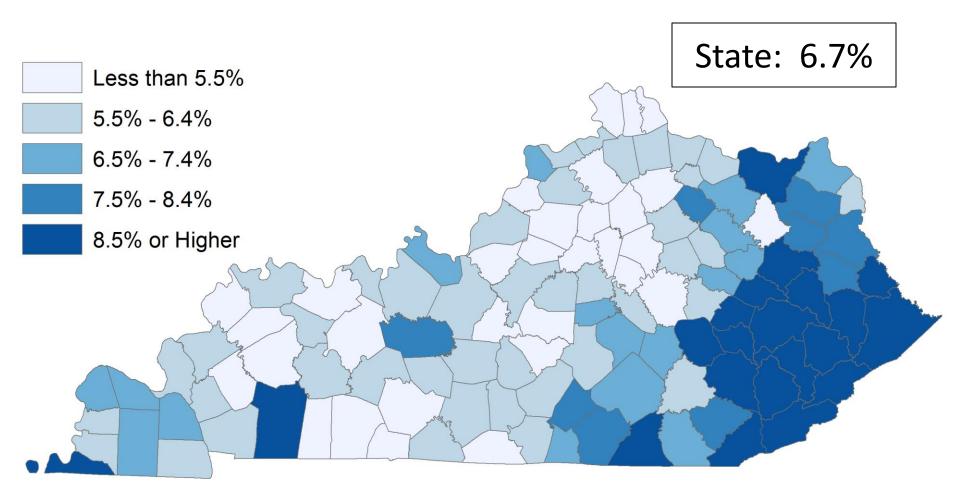




LOUISVILLE.

30

Current Unemployment

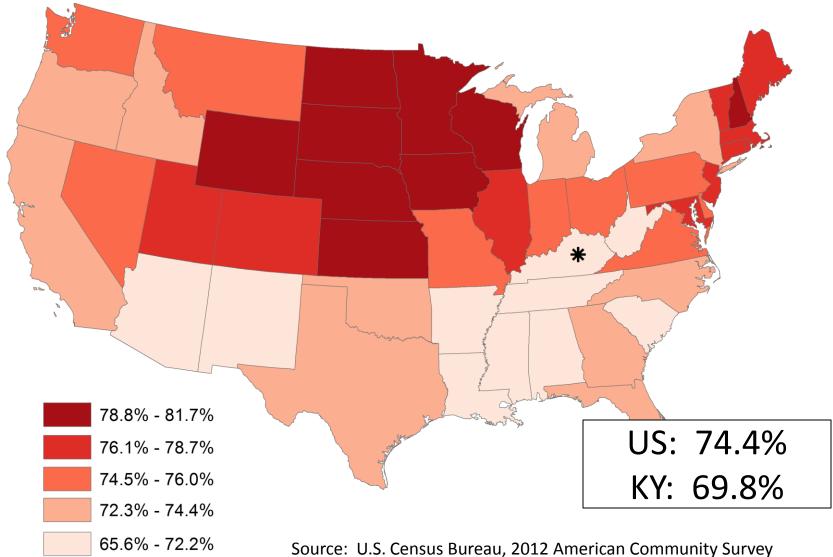


Source: Bureau of Labor Statistics, September 2014



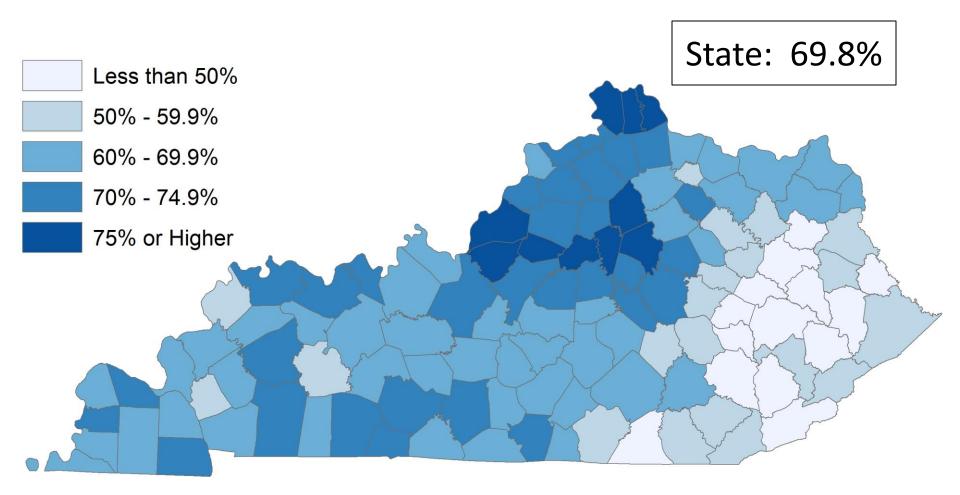


Labor Force Participation





Labor Force Participation



Source: U.S. Census Bureau, 2012 American Community Survey





33

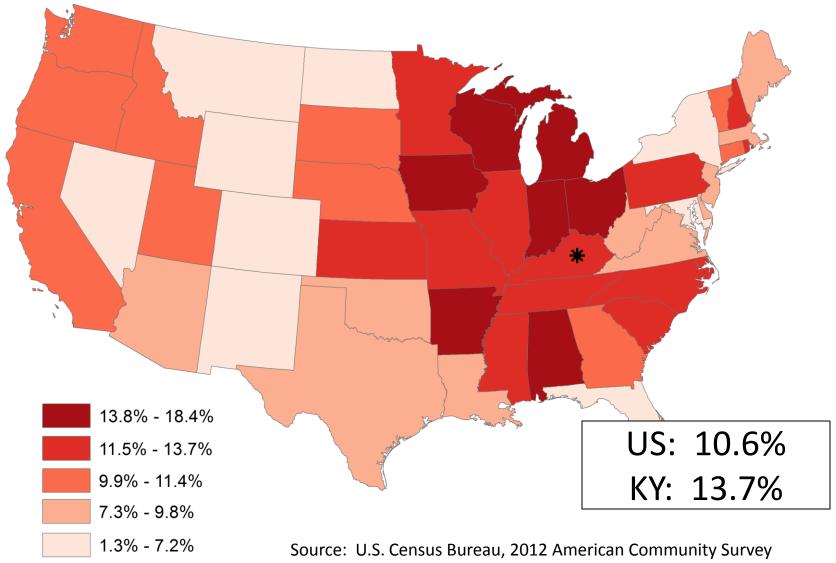
GDP

- In 2013, Kentucky's GDP was 183 \$bn, ranking it 28th out of the 51 states (+DC)
- Kentucky's GDP falls between the GDP of the Ukraine and the GDP of New Zealand
- The largest single contributor to GDP was government (14.6%) – second was finance, insurance, and real estate (14.3%)





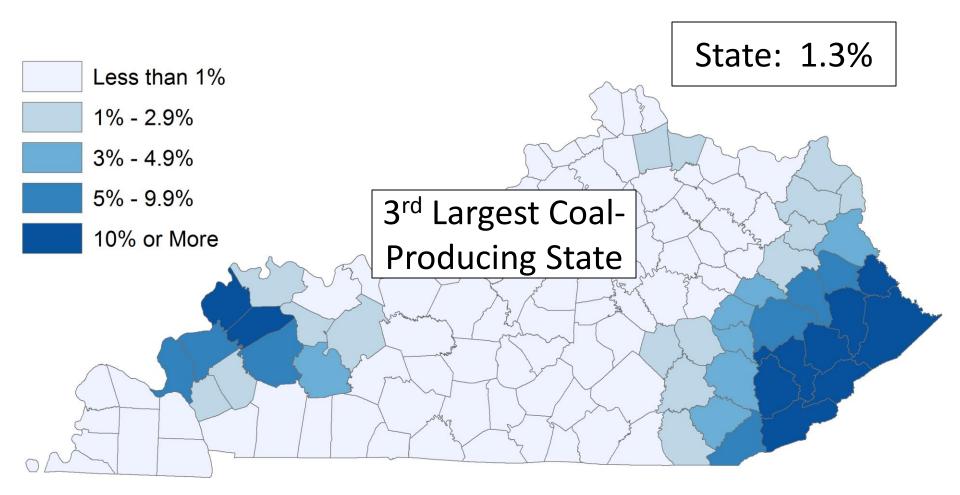
Manufacturing Employment





35

Mining Employment

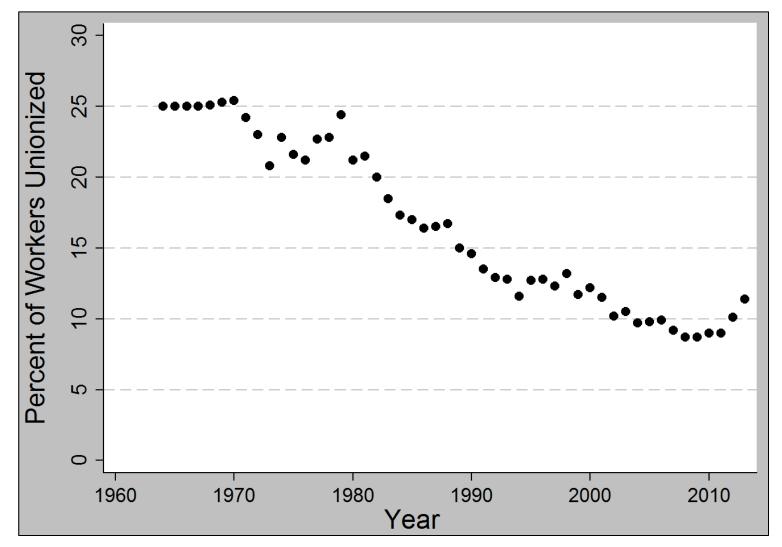


Sources: U.S. Census Bureau, Longitudinal Employer-Household Dynamics, National Mining Association





Union Membership



Source: Hirsch BT, Macpherson DA, and Vroman WG. 2001.



Estimates of union density by state. Monthly Labor Review 124(7)

UNIVERSITY OF

Largest Public Employers





UNIVERSITY OF









Largest Private Employers

Humana















Corporate Headquarters



Louisville





Covington



Highland Heights





Louisville

LEXMARK

Lexington



BROWN-FORMAN

Louisville



Lexington



Value. Trust. Performance.

Louisville



Louisville

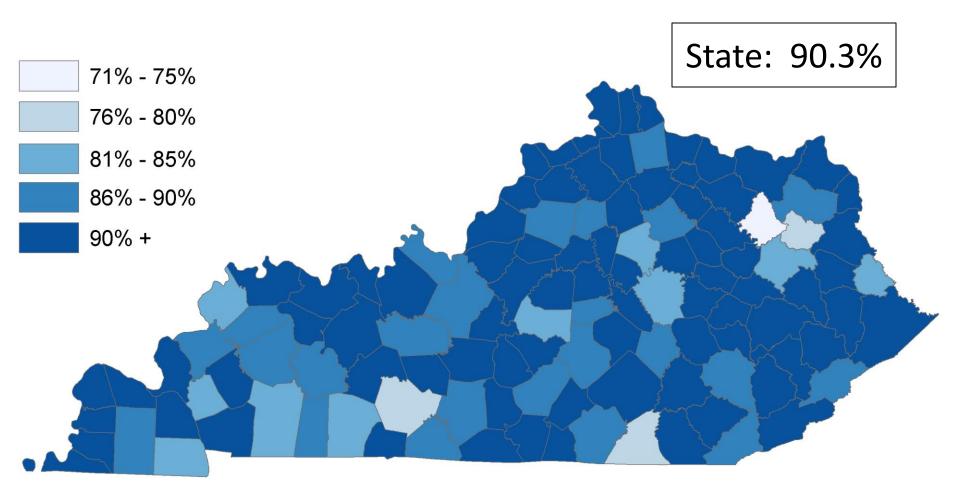
UNIVERSITY

Politics





2012 Registered Voters

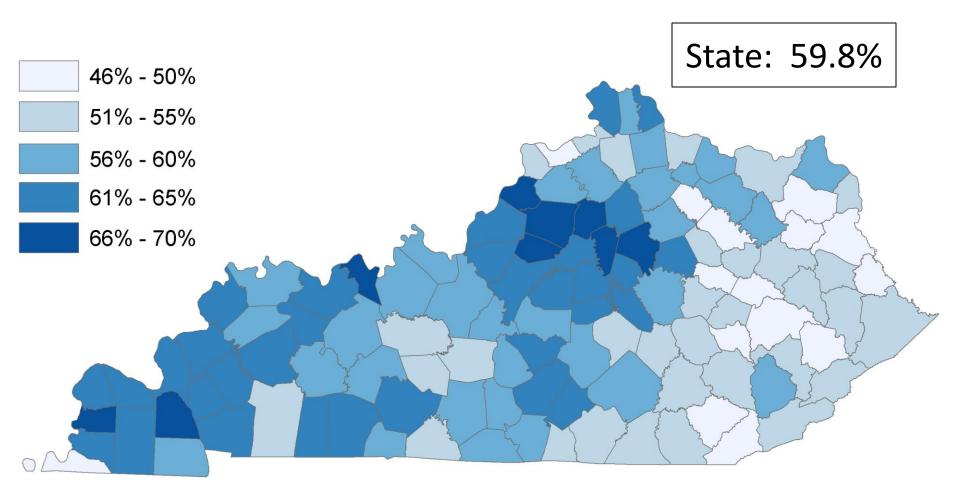


Source: Kentucky State Board of Elections; U.S. Census Bureau, 2012 Population Estimates





2012 Active Voters

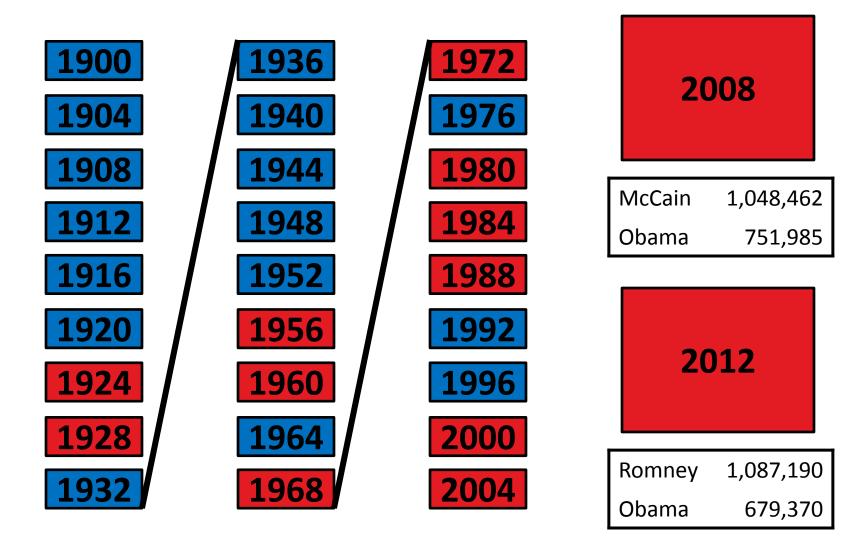


Source: Kentucky State Board of Elections





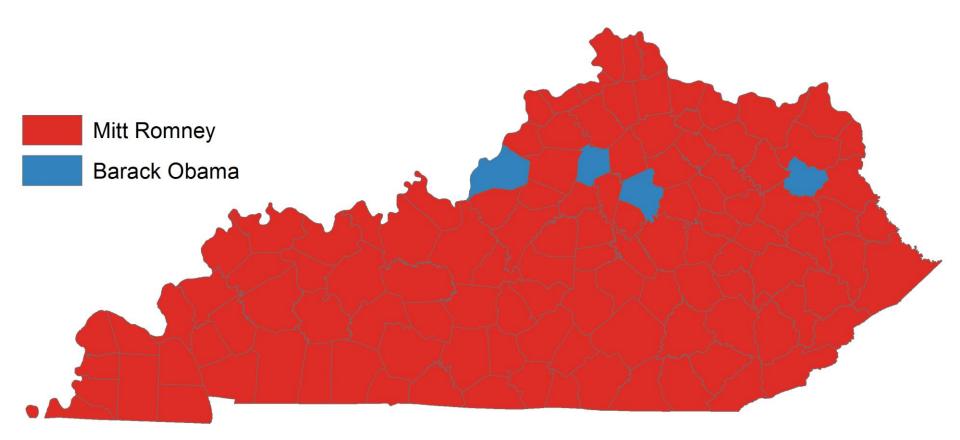
Presidential Elections







2012 Presidential Election

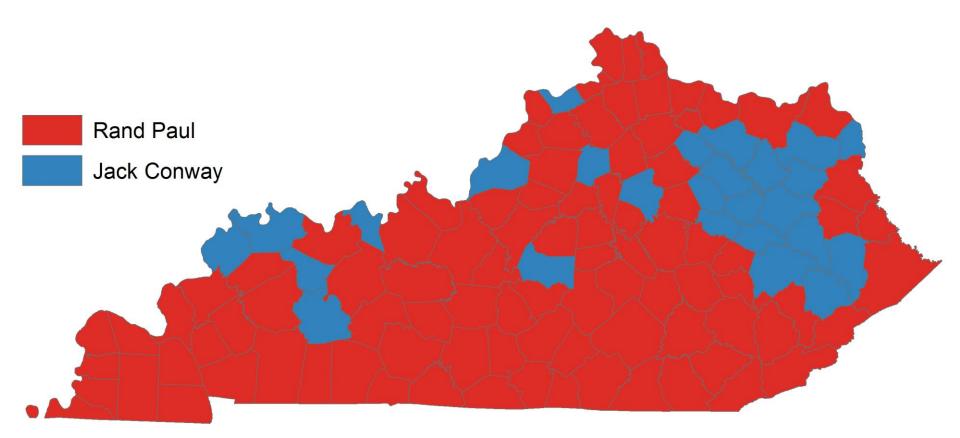


Source: Kentucky State Board of Elections





2010 Senatorial Election



Source: Kentucky State Board of Elections





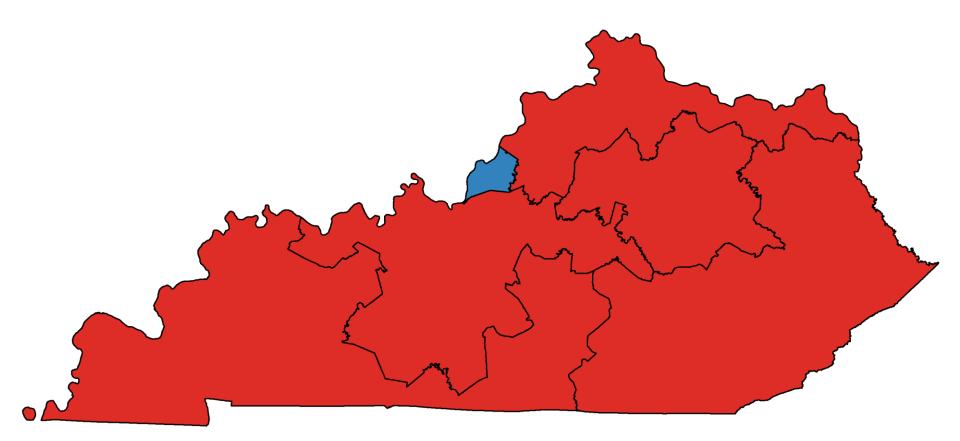
Congressional Districts

- Kentucky currently has 6 seats in the House of Representatives
- The 1990 Census reapportionment led to the a loss of a district (from 7 to the current 6)
- Since 1930, Kentucky has lost 3 seats to reapportionment (NY lost 16, PA lost 15)





2012 House Election



Source: Kentucky State Board of Elections





Acknowledgments





Kentucky: Demographics, Economics, and Politics

Matt Ruther, Ph.D. matthew.ruther@louisville.edu

Kentucky State Data Center http://ksdc.louisville.edu



